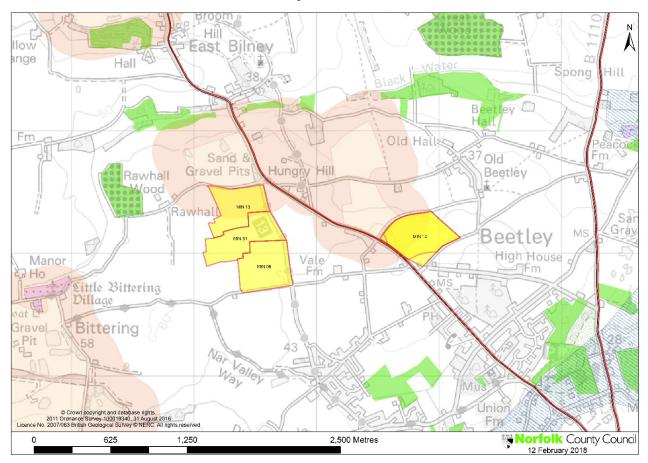
## **Appendix C - Maps of Proposed Mineral Extraction Sites**

		Page
Map Legend		<b>C3</b>
Breckland site	es	<b>C4</b>
MIN 12	land north of Chapel Lane, Beetley	C4
MIN 51 & MIN	I 13 land west of Bilney Road, Beetley	C4
MIN 08	land north of Stoney Lane, Beetley	C4
MIN 23	land north of Back Lane, Beeston	C4
MIN 200	land west of Cuckoo Lane, Carbrooke	C5
MIN 116	land at Woodrising Road, Cranworth	C5
MIN 35	land at Heath Road, Quidenham	C6
MIN 102	land at North Farm, south of the River Thet, Snetterton	C6
MIN 201	land at Swangey Farm, north of North Road, Snetterton	C6
Broadland si	tes	<b>C7</b>
MIN 55	land at Keepers Cottage, Attlebridge	C7
MIN 202	land south of Reepham Road, Attlebridge	C7
MIN 48	land at Swannington Bottom Plantation, Felthorpe	C7
MIN 37	land at Mayton Wood, Coltishall Road, Buxton	C7
MIN 64	land at Grange Farm, Buxton Road, Horstead	C7
MIN 65	land north of Stanninghall Quarry	C8
MIN 96	land at Grange Farm, Spixworth	C8
Great Yarmouth sites		C9
MIN 203	land north of Welcome Pit, Burgh Castle	C9
MIN 38	land at Waveney Forest, Fritton	C9
King's Lynn	and West Norfolk sites	C10
MIN 6	land off East Winch Road, Mill Drove, Middleton	C10
MIN 45	land north of Coxford Abbey Quarry, East Rudham	C10
MIN 204	land north of Lodge Road, Feltwell	C11
MIN 19 & MIN	I 205 land north of the River Nar, Pentney	C11
MIN 74	land at Turf Field, Watlington Road, Tottenhill	C12
MIN 76	land at West Field, Watlington Road, Tottenhill	C12
MIN 77	land at Runns Wood, south of Whin Common Road, Tottenhill	C12
MIN 206	land at Oak Field, west of Lynn Road, Tottenhiill	C12
MIN 32	land west of Lime Kiln Road, West Dereham	C12

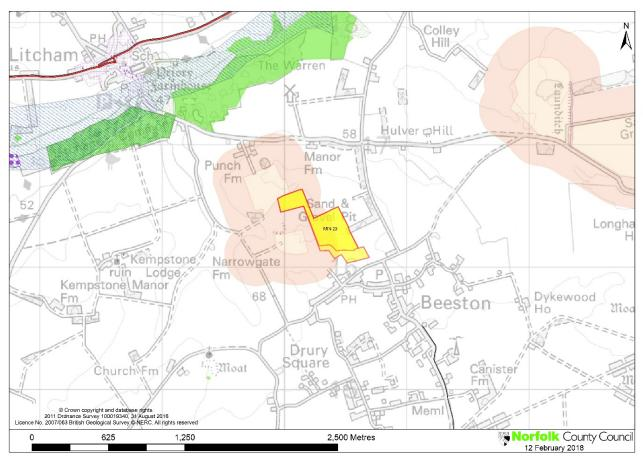
Silica Sand		C13
MIN 40	land east of Grandcourt Farm, East Winch	C13
SIL01	land at Mintlyn South, Bawsey	C13
AOS E	land to the north of Shouldham	C14
AOS F	land to the north of Stow Bardolph	C14
AOS I	land to the east of South Runcton	C15
AOS J	land to the east of Tottenhill	C15
SIL02	land at Shouldham and Marham	C16
North Norfolk sites		
MIN 69	land north of Holt Road, Aylmerton	C16
MIN 71	land west of Norwich Road, Holt	C17
MIN 115	land at Lord Anson's Wood, near North Walsham	C17
MIN 207	land at Pinkney Field, Briston	C18
MIN 208	land south of Holt Road, East Beckham	C18
South Norfolk sites		
MIN 209	land adjacent to the A143, Earsham (Extension Area 1)	C19
MIN 210	land adjacent to the A143, Earsham (Extension Area 2)	C19
MIN 211	land west of Bath Hills Road, Earsham (Extension Area 3)	C19
MIN 25	land at Manor Farm (between Loddon Road and Thorpe Road),	
	Haddiscoe	C19
MIN 92	land east of Ferry Lane, Heckingham	C20
MIN 212	land south of Mundham Road, Mundham	C20
MIN 79	land north of Hickling Lane, Swardeston	C21
MIN 80	land south of Mangreen Hall Farm, Swardeston	C21

Logand			
Legend			
Areas of Search and proposed sites			
Areas of Search			
Proposed area not to be extracted			
mineral sites proposed for Local Plan review			
Safeguarded existing Mineral and Waste sites			
Safeguarded Existing Mineral Extraction Sites			
Safeguarded Existing Mineral Infrastructure			
Safeguarded Existing Waste Management sites			
Safeguarded Existing Key Wastewater Treatment Works			
Consultation area for safeguarded mineral extraction sites-existing			
Consultation area for safeguarded mineral infrastructure-existing			
Consultation area for safeguarded waste management sites-existing			
Consultation area for safeguarded key WWTW-existing			
Road Network			
Trunk Roads			
A Roads			
Designated Lorry Routes in Norfolk			
Landscape designations			
North Norfolk Heritage Coast			
Core_River_Valleys			
Area of Outstanding Natural Beauty (AONB)			
Broads Authority Executive Area			
Environmental designations			
Local Nature Reserves			
National Nature Reserves			
Special Protection Area (SPA)			
Special Area of Conservation (SAC)			
Site of Special Scientific Interest (SSSI)			
Ramsar sites			
County Wildlife Sites			
Mitigation zone for Stone Curlews			
Protection zone for Stone Curlews			
Ancient Woodland			
Regionally Important Geological Sites (RIGS)			
Heritage designations			
Registered Historic Parks and Gardens			
Scheduled Monuments			
Listed Buildings			
Conservation Areas			
Unregistered Historic Parks and Gardens			

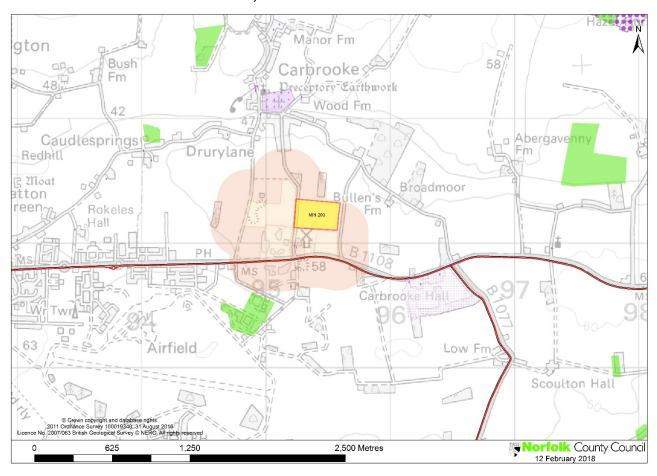
## Proposed sites in Beetley: MIN 08 - land north of Stoney Lane, MIN 12 - land north of Chapel Lane, MIN 13 & MIN 51 - land west of Bilney Road



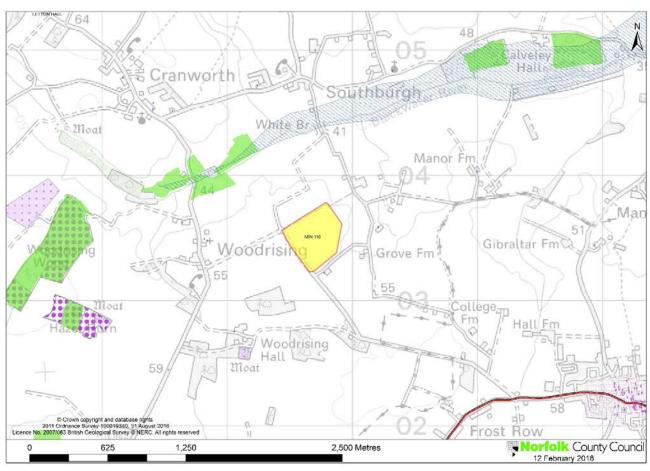
MIN 23 - land north of Back Lane, Beeston



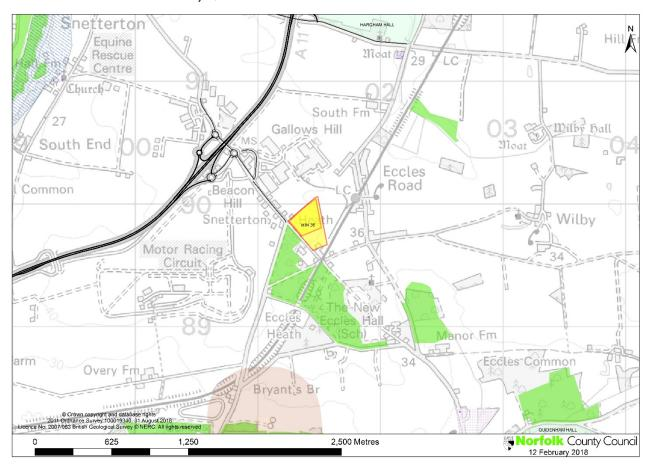
MIN 200 - land west of Cuckoo Lane, Carbrooke



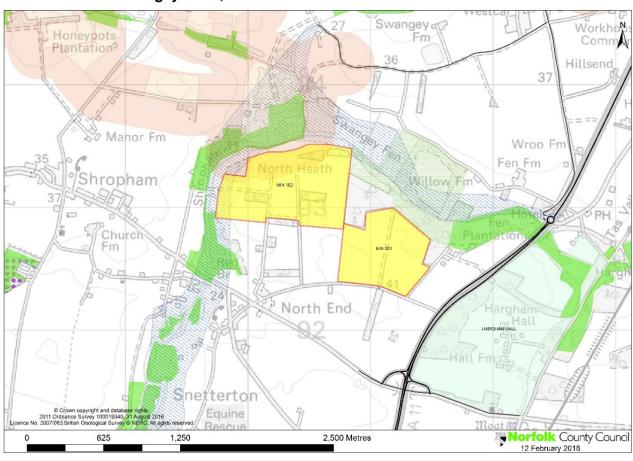
MIN 116 - land at Woodrising Road, Cranworth



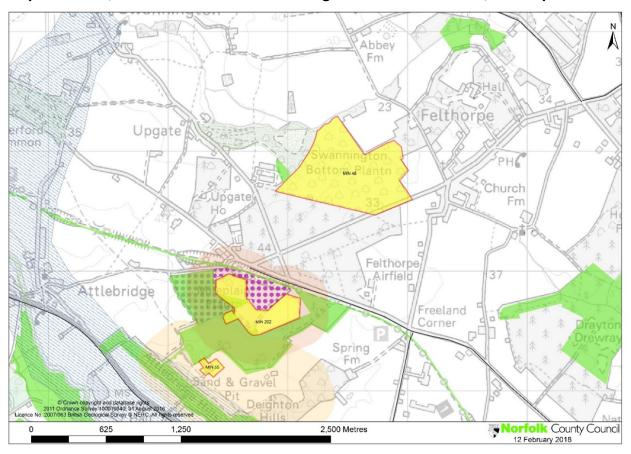
MIN 35 - land at Heath Road, Quidenham



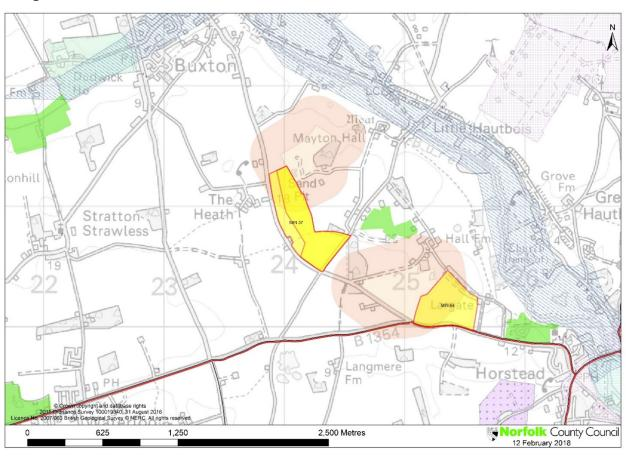
Proposed sites at Snetterton: MIN 102 - land at North Farm, south of the River Thet and MIN 201 - land at Swangey Farm, north of North Road



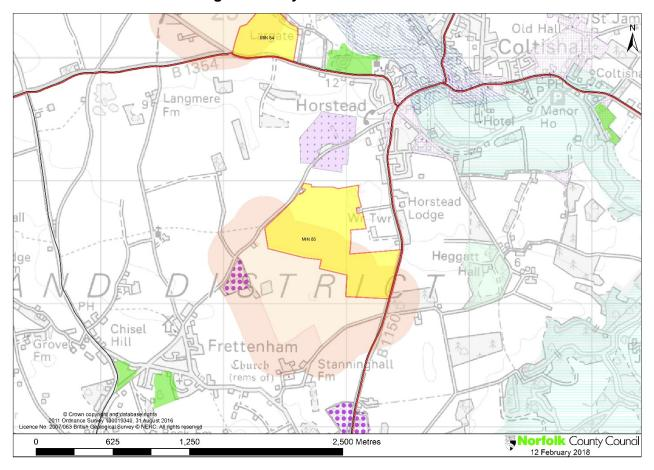
Proposed sites in Attlebridge: MIN 55 - land at Keepers Cottage and MIN 202 - land south of Reepham Road, and MIN 48 - land at Swannington Bottom Plantation, Felthorpe



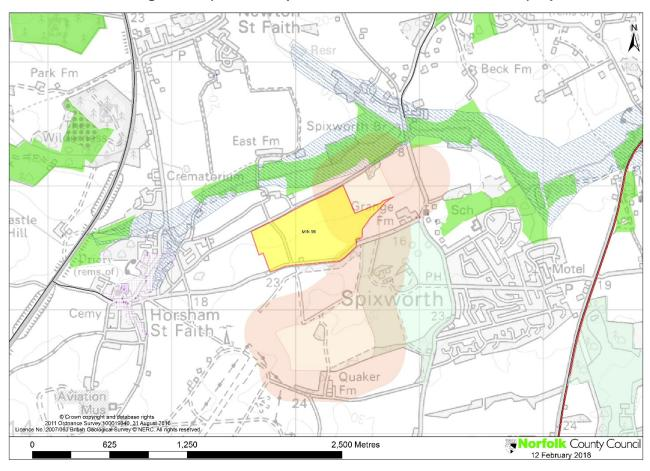
Proposed sites: MIN 37 - land at Mayton Wood, Coltishall Road, Buxton and MIN 64 - land at Grange Farm, Buxton Road, Horstead



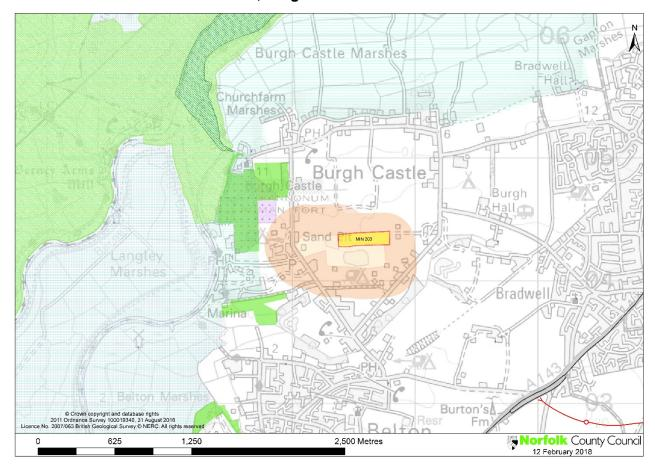
MIN 65 - land north of Stanninghall Quarry



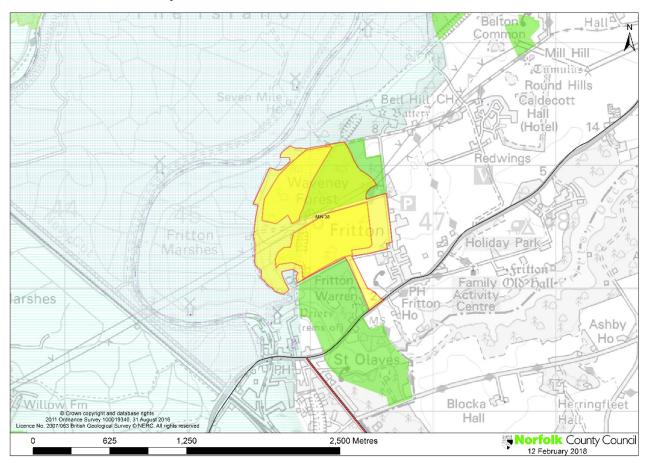
MIN 96 - land at Grange Farm (between Spixworth Road and Coltishall Lane), Spixworth



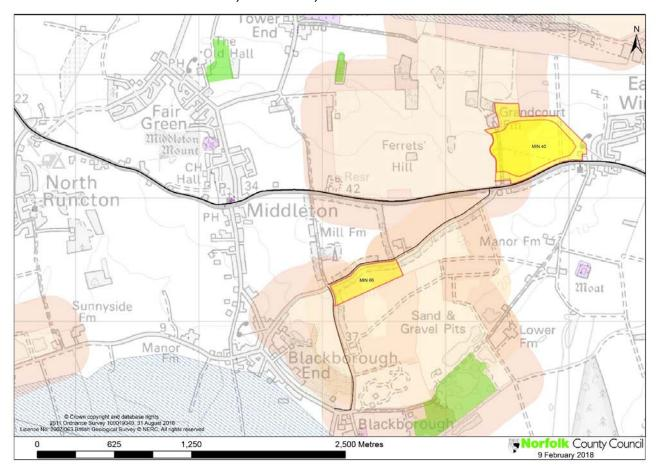
MIN 203 - land north of Welcome Pit, Burgh Castle



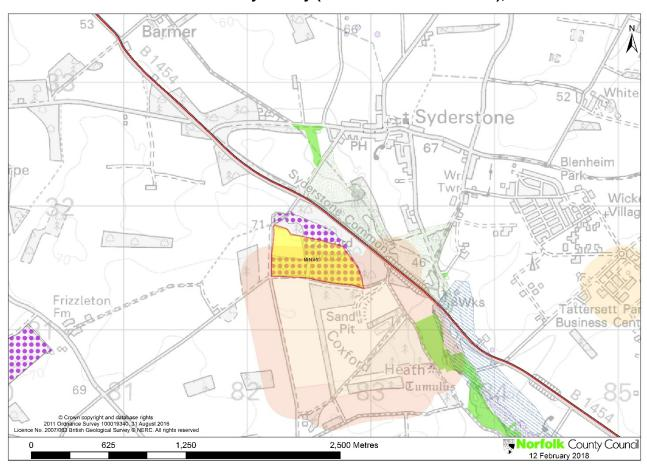
MIN 38 - land at Waveney Forest, Fritton



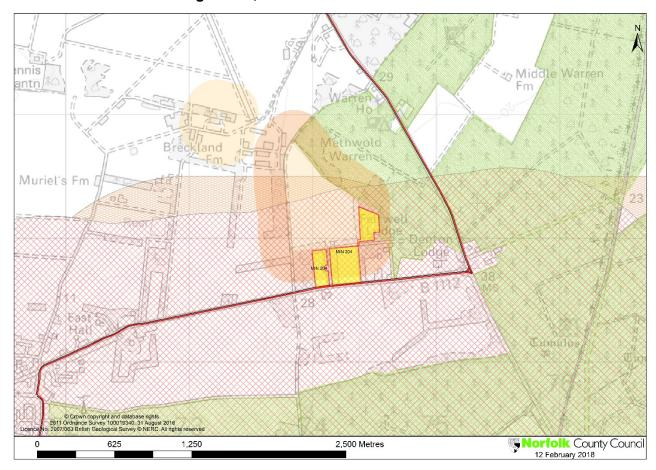
MIN 6 - land off East Winch Road, Mill Drove, Middleton



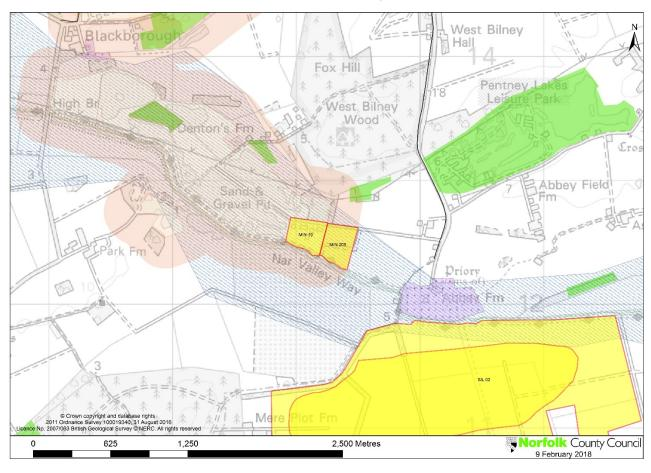
MIN 45 - land north of Coxford Abbey Quarry (south of Fakenham Road), East Rudham



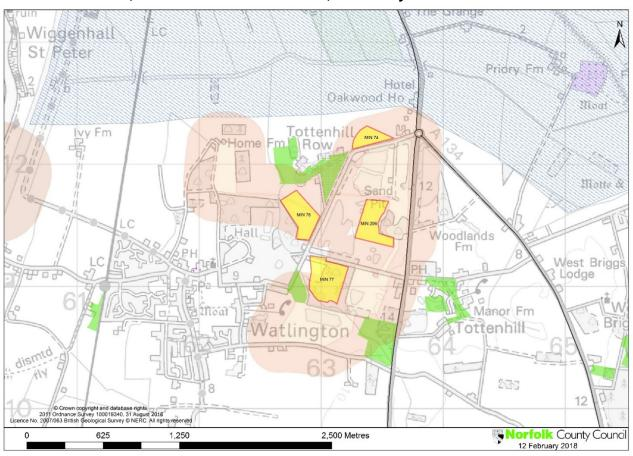
MIN 204 - land north of Lodge Road, Feltwell



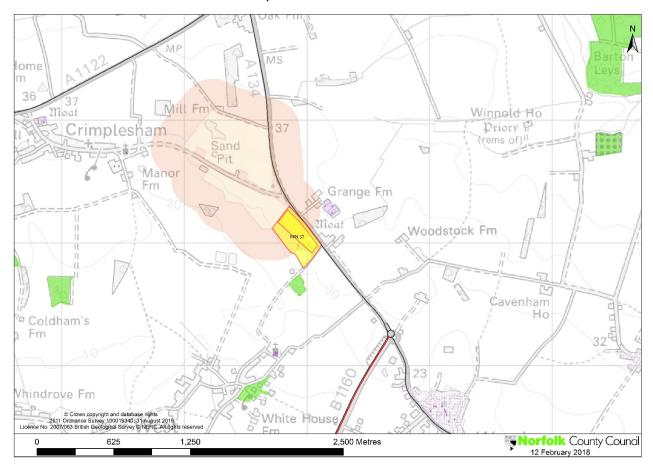
MIN 19 & MIN 205 - land north of the River Nar, Pentney



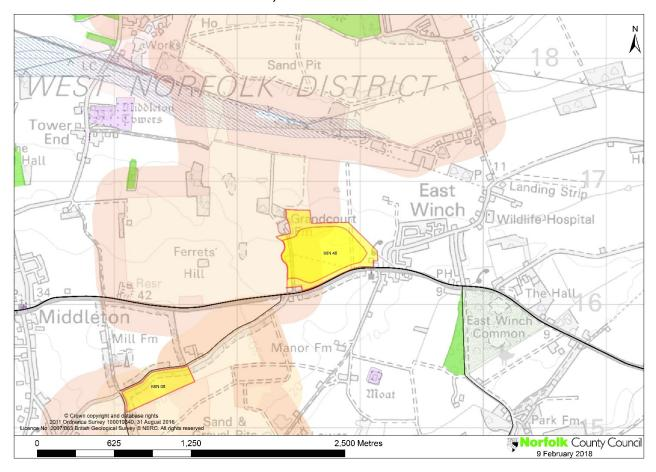
Proposed sites at Tottenhill: MIN 74 – land at Turf Field, MIN 76 – land at West Field, MIN 77-land at Runs Wood, MIN 206 – land at Oak Field, west of Lynn Road



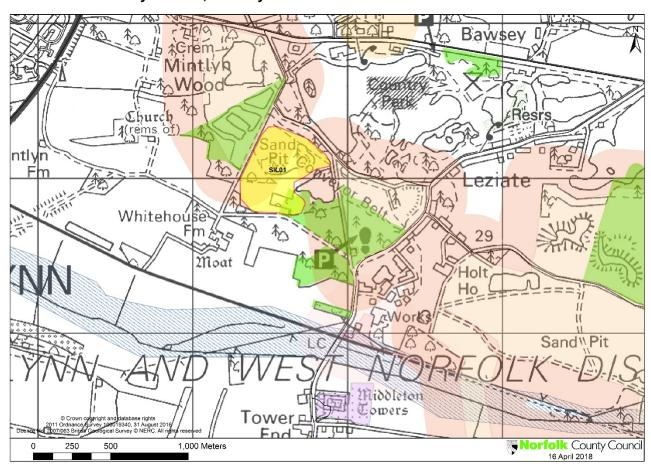
MIN 32 – land west of Lime Kiln Road, West Dereham



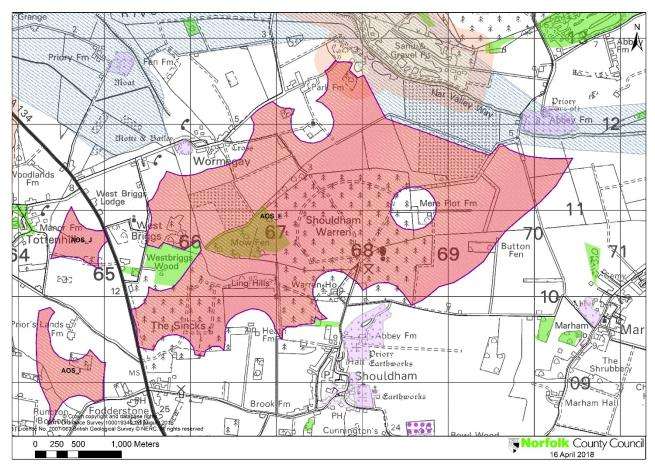
MIN 40 - land east of Grandcourt Farm, East Winch



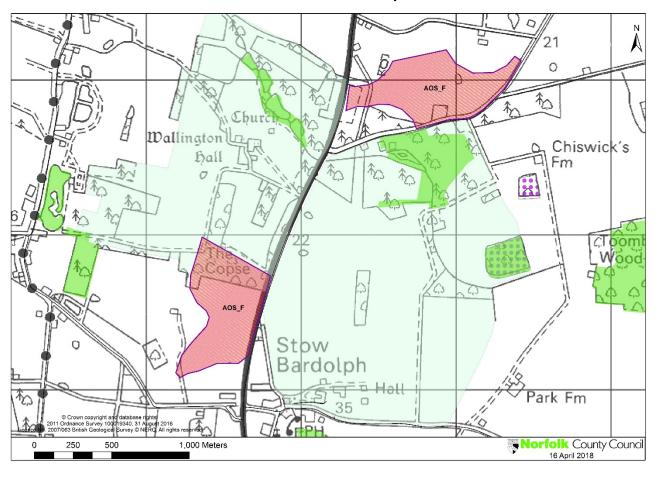
SIL01 - land at Mintlyn South, Bawsey



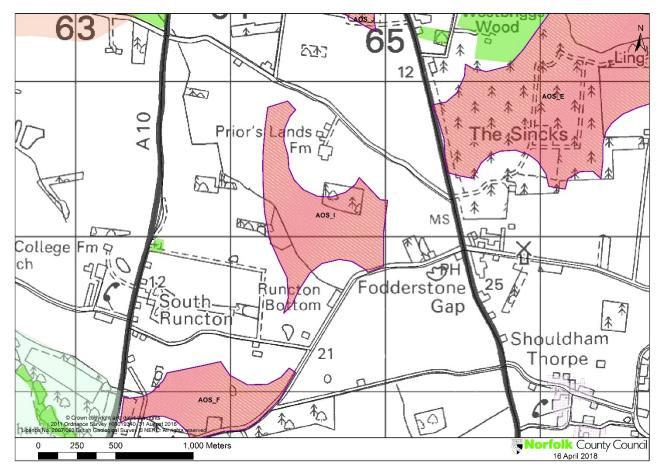
Area of Search: AOS E Land to the north of Shouldham



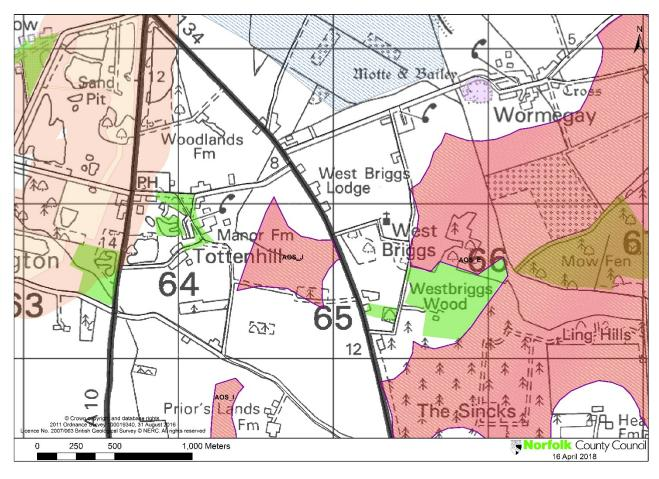
Area of Search: AOS F Land to the north of Stow Bardolph



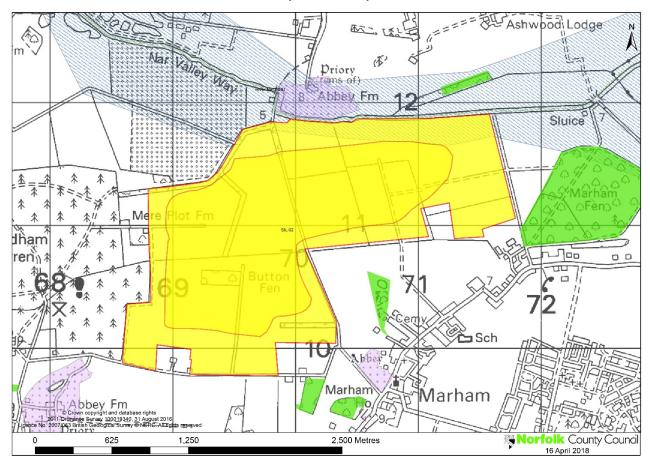
Area of Search: AOS I Land to the east of South Runcton



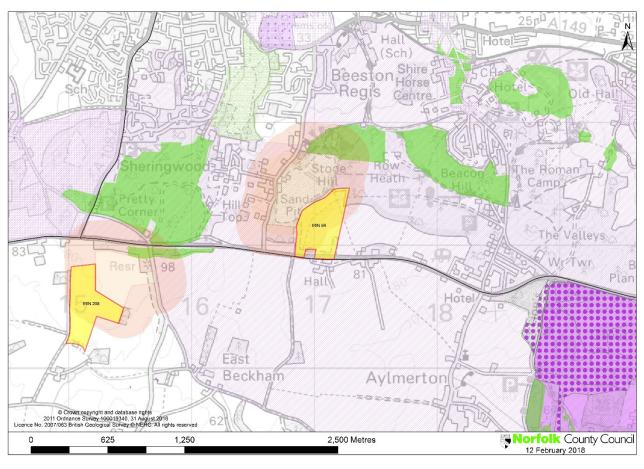
Area of Search: AOS J Land to the east of Tottenhill



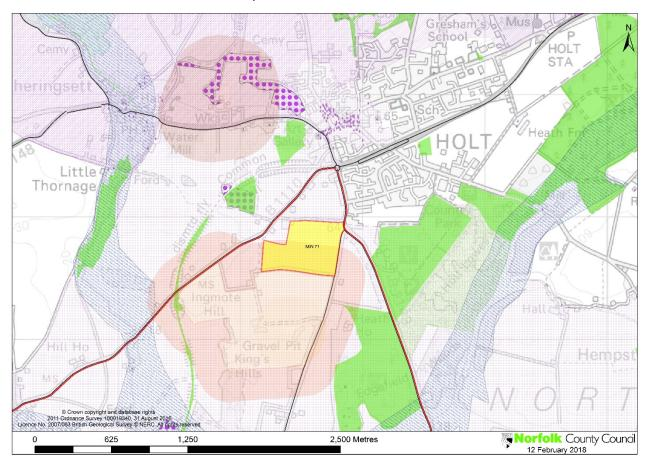
SIL 02 - land at Shouldham and Marham (silica sand)



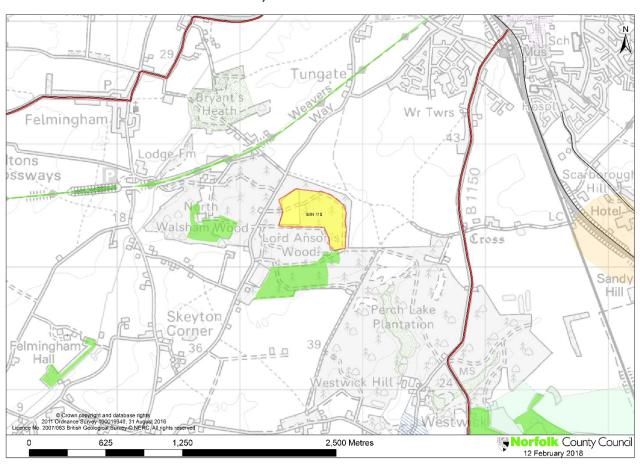
MIN 69 - land north of Holt Road, Aylmerton



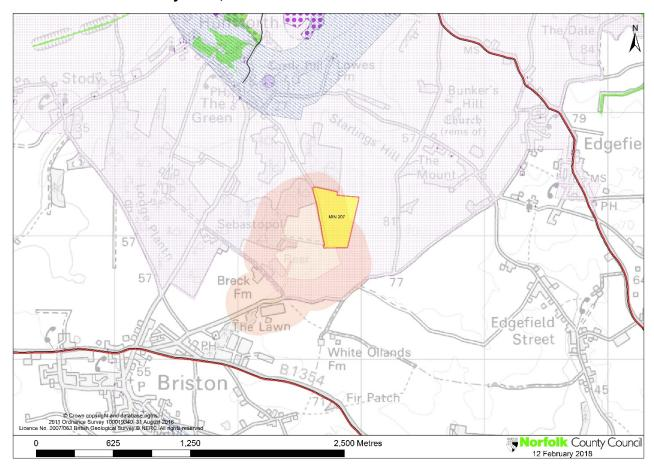
MIN 71 - land west of Norwich Road, Holt



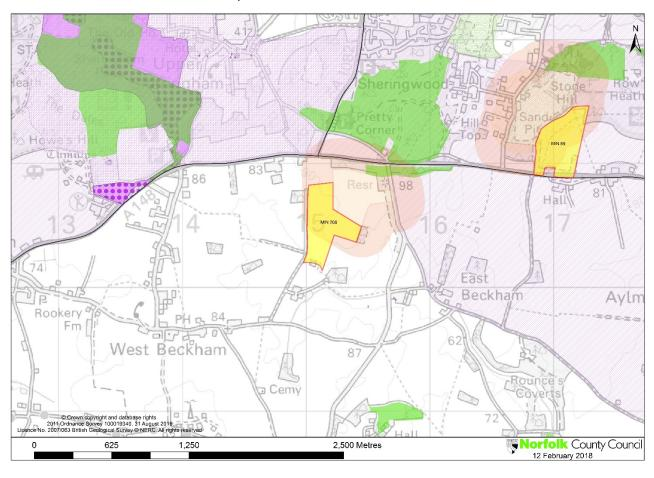
MIIN 115 - land at Lord Anson's Wood, near North Walsham



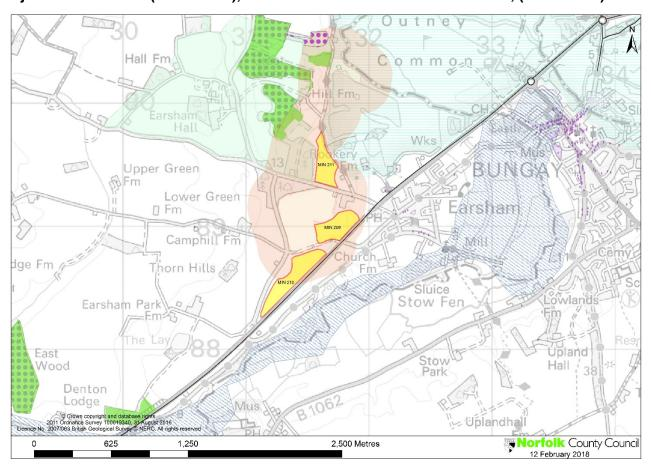
MIN 207 - land at Pinkney Field, Briston



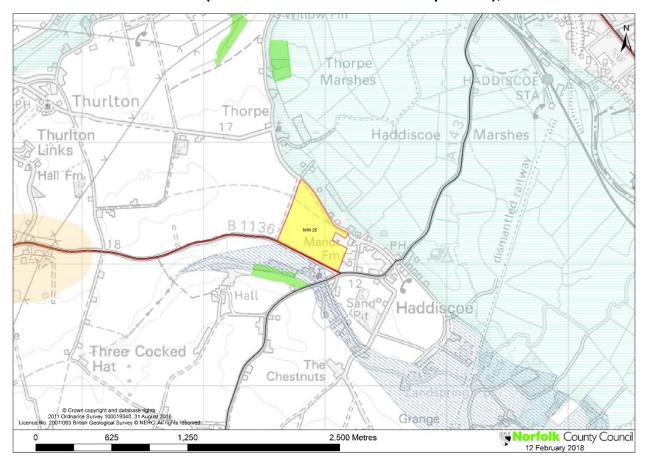
MIN 208 - land south of Holt Road, East Beckham



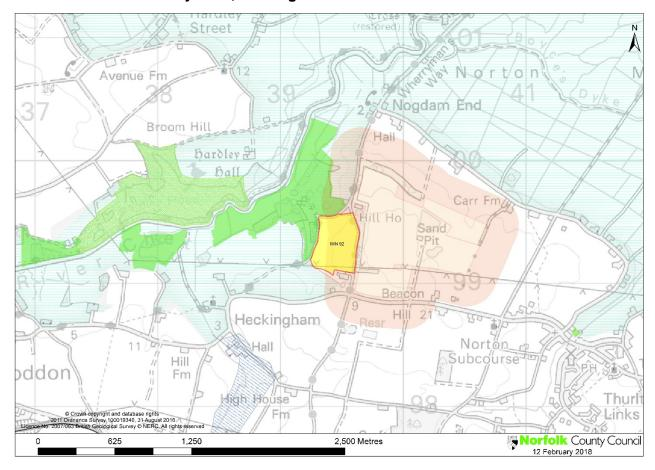
Proposed sites at Earsham: MIN 209 – land adjacent to the A143 (extn area 1), MIN 210 – land adjacent to the A143 (extn area 2), MIN 211 - land west of Bath Hills Road, (extn area 3)



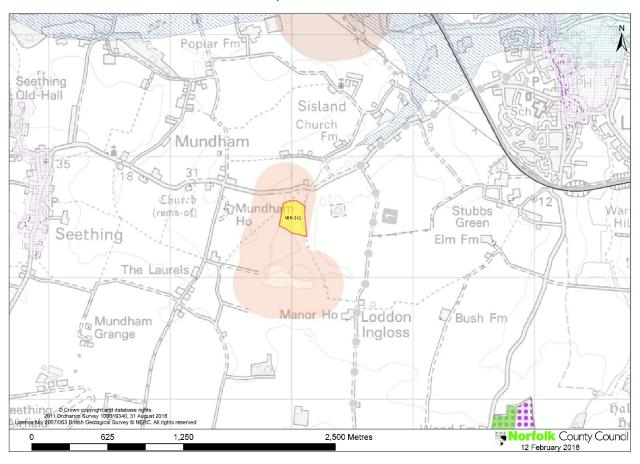
MIN 25 - land at Manor Farm (between Loddon Road and Thorpe Road), Haddiscoe



MIN 92 - land east of Ferry Lane, Heckingham



MIN 212 - land south of Mundham Road, Mundham



## Proposed sites at Swardeston: MIN 79 - land north of Hickling Lane, and MIN 80 - land south of Mangreen Hall Farm

